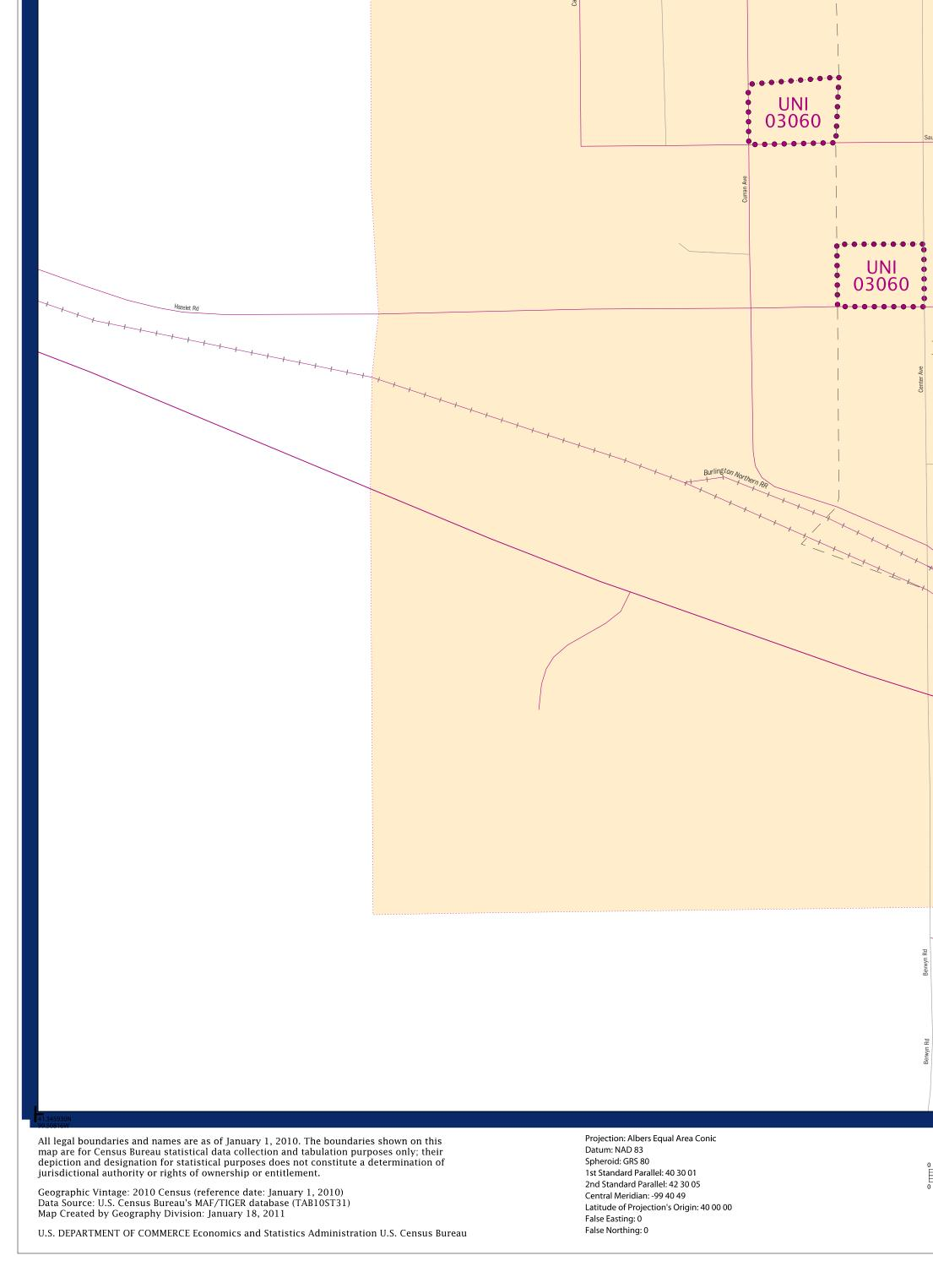
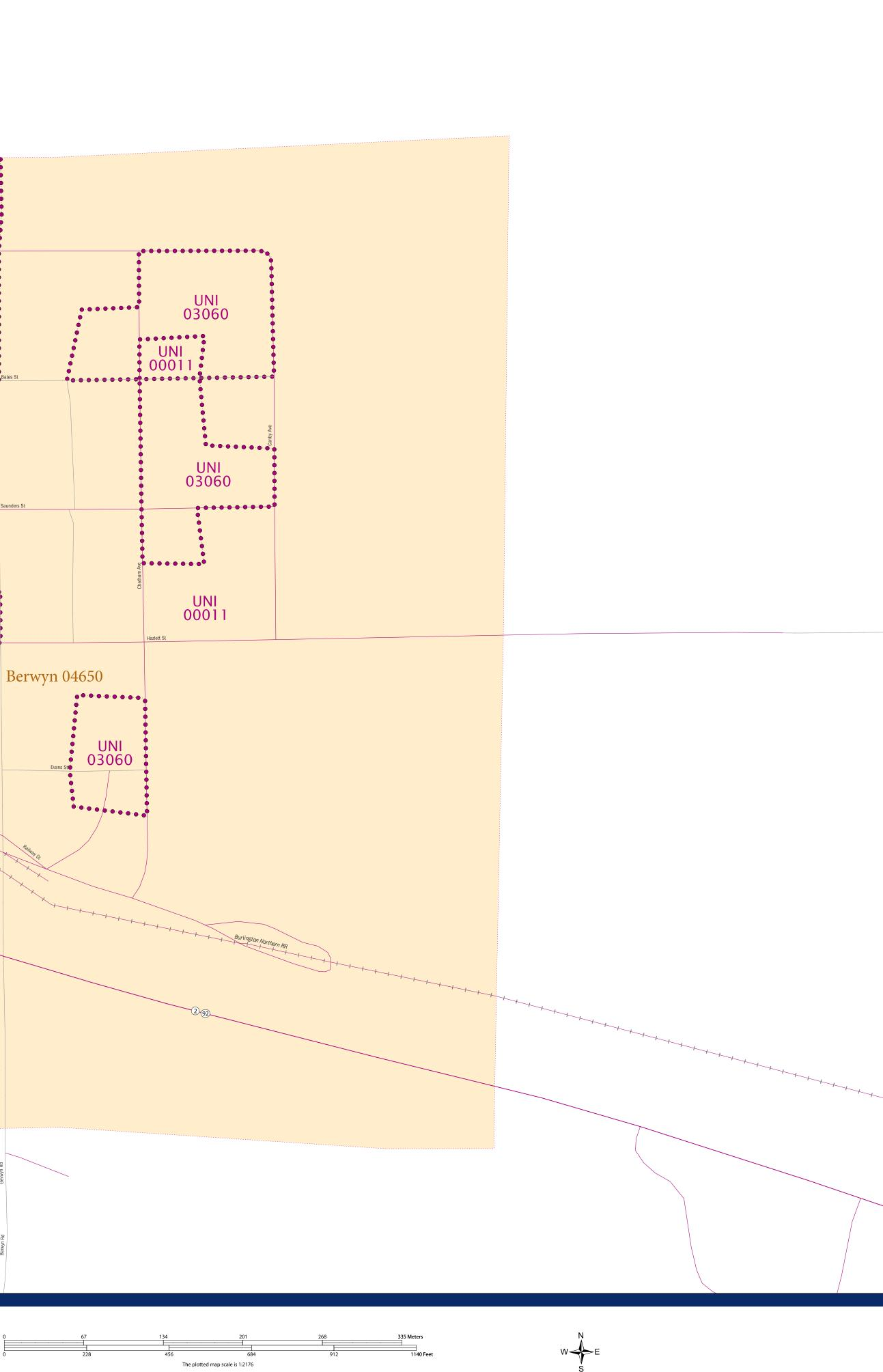
SCHOOL DISTRICT REFERENCE MAP (2010 CENSUS): Custer County, NE




UNI 03060

Bates St



U S C E N S U S B U R E A U




INSET SHEET B1

Total Sheets: 4 - Index Sheets: 0 - Parent Sheets: 1

- Inset Sheets: 3

U.S. Highway2 Swamp or Marsh Swamp or Marsh Glacier Glac	Federation L'ANSE RES 1880 Off: Recervation Trust T1880 State American Indian Tama Res 4125 Adada Native Regional + + + + + + NANAA ANRC 52120 State (or staticically quarkale entity) Q Q Q Q Q Q State (or staticically quarkale entity) Q Q Q Q Q Q State (or staticically quarkale entity) Q Q Q Q Q Q State (or staticically quarkale entity) Q Q Q Q Q Q Nince Civil Division Q Q Q Q Q Q Consolidated City Q Q Q Q Q Consolidated City Q Q Q Q Q Consolidated City Q Q Q Q Q Unified School District UNI Q 3370 Secondary School District UNI Q 2220 DESCRIPTION SYMBOL DESCRIPTION State Highway Q Q Q Q Value Body Q Q Q Q State Aname Charles Q Q Q Q Q State Highway Q Q Q Q Q Q St	Federation L'ANSE RES 1880 Orit-Reservation Trust T1880 State American Indian Tama Res 4125 Alaska Native Regional + + + + + + NANA ANNC 52120 State (or staticially guaralant entry) I I I I I I I I I I I I I I I I I I I	Federation L'ANSE RES 1880 Off: Reservation Trust T1880 State American Indian Tama Res 4125 Alaska Native Regional + + + + + NANA ANRC 52120 State (or statistically guarabate entry) I I I I I I I I I I I I I I I I I I I	Federation L'ANSE RES 1880 Off: Reservation Trust T1880 Stat: American Indian Tama Res 4125 Alaska Native Reginal + + + + + + NANA ANRC 52120 Stat: Corporation # # # # # # # NEW YORK 36 Capporation # # # # # # # NEW YORK 36 Capporation # # # # # # # NEW YORK 36 Capporation # # # # # # NEW YORK 36 Capporation # # # # # # # NEW YORK 36 Capporation # # # # # # NEW YORK 36 Capporation # # # # # # NEW YORK 36 Capporation # # # # # # # NEW YORK 36 Capporation # # # # # # # NEW YORK 36 Consolidated City • • • • • • • • • • # ####################################			LEGEN	ND		
Reservation CANSE RES 1880 Off-Reservation Trust T1880 State American Indian Tama Res 4125 Adada Native Regional + + + + + + Adada Native Regional + + + + + + Adada Native Regional + + + + + + Adada Native Regional # # # # # # + + + + Mack Native Regional # # # # # # + + + + Mance Civil Division # # # # # # + + + + Mance Civil Division # # # # # # # # # Mine Civil Division # # # # # # # # # # # # # # # # # # #	Reservation CANSE RES 1880 Off-Reservation Trust T1880 State American Indian Tama Res 4125 Adada Native Regional + + + + + + Adada Native Regional + + + + + + Adada Native Regional + + + + + + Adada Native Regional # # # # # # + + + + Mackin Native Regional # # # # # # + + + + Mackin Native Regional # # # # # # + + + + Marce Civit Division # # # # # # # + + + + Mackin Native Regional # # # # # # # + + + + Marce Civit Division # # # # # # # # + + + + Marce Civit Division # # # # # # # # + + + + Marce Civit Division # # # # # # # # + + + + Marce Civit Division # # # # # # # # # # # # # # # # # # #	Reservation CANSE RES 1880 Off-Reservation Trust T1880 State American Indian Tama Res 4125 Adales Nitive Regional + + + + + + NAMA ANNEC 52120 State (a statistically equivalent milly) I I I I I I I I I I I I I I I I I I I	Reservation CANSE RES 1880 Off-Reservation Trust T1880 State American Indian Tama Res 4125 Adalea Native Regional Composition Corporation # # # # # # # # # # # # # # # # # # #	Reservation CANSE RES 1880 Off. Reservation Trust T1880 State American Indian Tama Res 4125 Adales Nitive Regional + + + + + + + NAMA ANNEC 52120 State (artistically equivalent entity) I I I I I I I I I I I I I I I I I I I					ABEL STY	LE
Land Tama Res 4125 State American Indian Sare American Indian Corporation Tama Res 4125 Alacka Native Regional + + + + + + NANA ANRC 52120 State (or statistically equivalent entity) 0 0 0 0 0 0 P I I NEW YORK 36 Counsel (or statistically equivalent entity) 0 0 0 0 0 0 P I I I NEW YORK 36 Counsel (or statistically equivalent entity) 0 0 0 0 0 0 P I I I NEW YORK 36 Consolidated City 0 0 0 0 0 0 P I I I NEW YORK 36 Consolidated City 0 0 0 0 0 0 P I I I NEW YORK 36 Consolidated City 0 0 0 0 0 0 P I I I NEW YORK 36 Consolidated City 0 0 0 0 0 0 P I I I NEW YORK 36 Consolidated City 0 0 0 0 0 0 P I I I NEW YORK 36 Consolidated City 0 0 0 0 0 0 P I I I NEW YORK 36 Consolidated City 0 0 0 0 0 0 P I I I NEW YORK 36 Consolidated City 0 0 0 0 0 0 P I I I NEW YORK 36 Consolidated City 0 0 0 0 0 0 P I I I NEW YORK 36 Consolidated City 0 0 0 0 0 0 P I I I NEW YORK 36 Consolidated City 0 0 0 0 0 0 P I I I NEW YORK 36 Consolidated City 0 0 0 0 0 0 P I I I NEW YORK 36 Secondary School District 0 99965 Elementary School District 0 99965 Elementary School District 0 99965 Elementary School District 0 99965 Elementary School District 0 1 P P I New York 1 Des State Highway 0 P I New York New	Land Image: Construction of the second o	Land Tama Res 4125 Alada Native Regional Tama Res 4125 Alada Native Res 4125 Alada Na	Land Incomposition State American Indian Composition Tama Res 4125 Alaska Native Regional Composition Image: Composition State American Indian Composition Image: Composition State American Indian Composition Image: Composition State American Indian Composition Image: Composition State Constitution Image: Composition State Constitution Image: Composition Consolidated City Image: Composition Consolidated City Image: Composition Consolidated City Image: Composition Unified School District Image: Composition Secondary School District Image: Composition State Highway Image: Composition Sta	Land Treedout Provide State Area Provide Area Area Provid		idian		. L'	'ANSE F	RES 1880
State American Indian Reservation Reservatio Reservation Reservation Reservation Reservati	Sile American Indian Tama Res 4125 Alada Native Regional ++++++ NANA ANRC 52120 Sile Corporation # # # # # # # # # # # # # # # # # # #	State American Indian Secondary Secondary Secondary School District	State American Indian Reservation Allow Regional Analax Native Regio	State American Indian Reservation Tama Res 4125 Adada Native Regional Adada Native Regional Adada Native Regional Adada Native Regional Addada Native Regional Addadad		st		т	1880	
Addata Native Regional + + + + + + NANA ANRC 52120 State for statistically equivalent entity: 0 0 0 0 0 0 0 NEW YORK 36 Comportation 0 0 0 0 0 0 Bristol town 074: Consolidated City 0 0 0 0 0 0 Bristol town 074: Consolidated City 0 0 0 0 0 0 MILLFORD 475 Incorporated Place 1-3 Davis 18100 Censol Designated Place Incline Village 35100 Unified School District 95965 Elementary School District 95965 Elementary School District 95966 State Highway 0 Cher Road Maath II Other Road Maath II Water Body Provide Release Work Road Maath II Other Road Maath II Work Road Interval Work Road Provide Release Work Road Interval	Addata Native Regional + + + + + + NANA ANRC 52120 State for statistically equivalent entity? 0 0 0 0 0 0 NEW YORK 36 Comportation 6 0 0 0 0 Bristol town 074 Consolidated City 0 0 0 0 0 0 Bristol town 074 Consolidated City 0 0 0 0 0 0 MILLFORD 475 Incorporated Place 1.3 Davis 18100 Censol dated City 0 0 0 0 0 MILLFORD 475 Incorporated Place 1.3 Davis 18100 Censol dated City 0 0 0 0 0 MILLFORD 475 Incorporated Place 1.3 Davis 18100 Censol dated City 0 0 0 0 MILLFORD 475 Incline Village 35100 Unified School District 03370 Secondary School District 95965 ELMO Description SYMBOL DESCRIPTION SYMBOL Internate 0 Montu Glader Provide Lake V3. Highway -2 Swamp or Monh Provide Lake State Highway -3 -4 Montu Provide Lake Weight addit a false MCD boundaries coincide, the map shows the boundary symbol for only the highest-ranking of these boundaries. Prosentine Are <td>Addata Native Regional + + + + + + NANA ANRC 52120 State (pratation entity) IIII IIIIIIIIIIIIIIIIIIIIIIIIIIIIIIII</td> <td>Name: A status of the statu</td> <td>Addata Native Regional + + + + + + NANA ANRC 52120 State (pratation entity) IIIIIIIIIIIIIIIIIIIIIIIIIIIIIIIIIIII</td> <td></td> <td></td> <td></td> <td></td> <td>ama Po</td> <td>c /175</td>	Addata Native Regional + + + + + + NANA ANRC 52120 State (pratation entity) IIII IIIIIIIIIIIIIIIIIIIIIIIIIIIIIIII	Name: A status of the statu	Addata Native Regional + + + + + + NANA ANRC 52120 State (pratation entity) IIIIIIIIIIIIIIIIIIIIIIIIIIIIIIIIIIII					ama Po	c /175
Carporation Carpor	Carporation Carporation Carporation Carporation Carporation Carporation Carporation Carporation Carporation Carporated Carporate Carporated Carporated Carporate Carporated Carporate Carporated Carporate Ca	Carporation Carporation Carporation Carporation Carporatically Consolidated City Consolidated City Consolidated City Consolidated City Consolidated City Consolidated City Consolidated Place Consolidated Cons	Carporation Carpor	Carporation Carporated Carporate Carporated Carporate Carporated Carporate			0 - 0 - 0 - 0 - 0 - 0 - 0 - 0		ama ke	54125
Courty (or statistically gan/actine triffy) Exercise 1 Incline Village 32100 Minor Circli Division (MCD) 1/3 0	Course of statistically E <td>Courty (or statistically generalized endity) Exercise to the file of the second endity of the second end to th</td> <td>County (or statistically) Exercise 1 Interview rolling 2 County (or statistically) ERIE 029 Minor Civil Division Image: Civil Division Image: Civil Division Consolidated City Image: Civil Division Image: Civil Division Unified School District Image: Civil Division Image: Civil Division Secondary School District Image: Civil Division State Division Secondary School District Image: Civil Division State Division Description SYMBOL Description SYMBOL Incernate Image: Civil Division State Division Image: Civil Division U3. Highway Image: Civil Division State Division Image: Civil Division State Lity Materia Civil Civ</td> <td>Courty (or statistically generative network) EVENUE OF THE COUNTY (STATISTICAL STATESTICS) County (or statistically generative network) EVENUE OF THE COUNTY (STATISTICS) Consolidated City Image: State Sta</td> <td>Alaska Native Regional Corporation</td> <td></td> <td>+ + + + +</td> <td>+ N</td> <td>IANA AI</td> <td>VRC 52120</td>	Courty (or statistically generalized endity) Exercise to the file of the second endity of the second end to th	County (or statistically) Exercise 1 Interview rolling 2 County (or statistically) ERIE 029 Minor Civil Division Image: Civil Division Image: Civil Division Consolidated City Image: Civil Division Image: Civil Division Unified School District Image: Civil Division Image: Civil Division Secondary School District Image: Civil Division State Division Secondary School District Image: Civil Division State Division Description SYMBOL Description SYMBOL Incernate Image: Civil Division State Division Image: Civil Division U3. Highway Image: Civil Division State Division Image: Civil Division State Lity Materia Civil Civ	Courty (or statistically generative network) EVENUE OF THE COUNTY (STATISTICAL STATESTICS) County (or statistically generative network) EVENUE OF THE COUNTY (STATISTICS) Consolidated City Image: State Sta	Alaska Native Regional Corporation		+ + + + +	+ N	IANA AI	VRC 52120
Carbon of statistically and the state of the	Cauly of statistically equivalent entity (MCD) 12 Minor Cycli Division (MCD) 12 Consolidated City 0 0 0 0 0 0 MILFORD 475 Incorporated Place 1.3 Davis 18100 Census Designated Place Incline Village 35100 Unified School District 0 3370 Secondary School District 0 599665 Elementary School District 0 5000 ESCRIPTION STMBOL DESCRIPTION State Highway 0 3 Highway 0 3 Highway 0 3 Highway 0 3 Highway 0 3 Highway 0 4 Highway 1 5 Highway 1 4 Highway 2 5 Highway 1 4 Highway 2 5 Highway 1 4 Highway 1 4 Highway 2 6 Highway 1 4 Highway 2 7 Highway 2 7 Highway 1 4 Highway 2 7 Highway 2 8 Highway 2 8 Highway 2 8 Highway 2 8 Highway 2 8 Highway 3 1 Highway 3	Carbon of statistically Carbon of the second state in the second state is a second state in the second state in the second state is a seco	County or statistically County or statistically Consolidated City Consolidated City C	County of statistically equivalent entity) County (or statistically equivalent entity) Consolidated City Consolidated	State (or statistically			<i>□</i> N	IEW YO	RK 36
Minor Chyl Division (MCD) 12 Image I and Ima	Minor Chyl Division (MCD)13 Image: Chyl Division (MCD)13 Image: Chyl Division (MCD)13 MILLFORD 4755 Consolidated City Image: Chyl Division (CDP) 3 Davis 18100 Image: Chyl Division (CDP) 3 Unified School District Image: Chyl Division (CDP) 3 Image: Chyl Division (CDP) 3 Davis 18100 Unified School District Image: Chyl Division (CDP) 3 Image: Chyl Division (CDP) 3 Image: Chyl Division (CDP) 3 Secondary School District Image: Chyl Division (CDP) 3 SYMBOL (CDP) 3 Image: Chyl Division (CDP) 3 DESCRIPTION SYMBOL (Chyl Chyl Division (CDP) 4 Image: Chyl CDP) 4 Image: Chyl Chyl Chyl CDP) 4 Interstate Image: Chyl Chyl Chyl CDP) 4 Image: Chyl Chyl Chyl CDP) 4 Image: Chyl Chyl Chyl CDP) 4 State Highway Image: Chyl Chyl CDP) 4 Image: Chyl Chyl CDP) 4 Image: Chyl Chyl CDP) 4 Yopernyline Image: Chyl CDP) 4 Image: Chyl CDP) 4 Image: Chyl CDP) 4 Where state, county, and/or MCD boundaries coincide, the map shows the boundary symbol for only the highest-ranking of these boundaries. Image: Chyl CDP) 4 Novisible Boundary or Peatre Not Elsewhere Classified Image: Chyl CDP 4 Image: Chyl CDP 4 Where state, county, and/or MCD boundaries are shown in the following a false NCD. A for following a plal	Minor Civil Division (MCD)1.2 In consolidated City In corporated Place MILLFORD 475 Incorporated Place Davis 18100 Incline Village 35100 Unified School District UNIfied School District UNIfied School District Secondary School District Sympositic Sympositic DESCRIPTION SYMBOL DESCRIPTION SYMBOL Internate Image in the state Body Pleasting Lake U.S. Highway -2 Svamp or Marsh Oktgleakee Swith Pleasting Lake VOIb That Saree Wat Maren In Glacter Pleasting Lake Prover Line Insert are Projecting Calcer Projecting N Nowrsible Boundary or Free Insert are Image in the state Park. Projecting N Property Line Outside Subject Area Image in the following a place name indicates that a false MCD boundaries coincide, the map shows the boundary or Feature No. 1 A 1°* following an MCD name denotes a false MCD. A 1°* following a place name indicates that a false MCD bexister, Marken indicates the place; MCD and Wisconsin. Minesute, Marken Marken indicates Marken indicates the place indicates with the same name and FIPS code as the place; the false MCD bashow. 1 A 1°* following an MCD name denotes a false MCD. A 1°* following a place name indicates that a false MCD exists with	Minor Civil Division (MCD)1.2 Image: Civil Division (MCD)1.2 Image: Civil Division (MCD)1.2 MILLFORD 475 Incorporated Place Image: Civil Division (Cipit) <	Minor Civil Division (MCD)1.2 Image: Civil Division (MCD)1.2 Image: Civil Division (MCD)1.2 MILFORD 475 Incorporated Place Davis 18100 Incline Village 35100 Unified School District UNIfied School District UNIfied School District Secondary School District Symposition State School District DESCRIPTION SYMBOL DESCRIPTION SYMBOL Interstate Image: Civil District Secondary School District State Highway U.S. Highway Image: Civil District Secondary School District Secondary School District U.S. Highway Image: Civil District Image: Civil District Secondary School District Secondary School District Value State Highway Image: Civil District Image: Civil District Image: Civil District Image: Civil District Value State Highway Image: Civil District Or Secondary Value State Highway Image: Civil District Or Secondary Image: Civil District Or Secondary Image: Civil District Or Secondary Value State Highway Image: Civil District Or Secondary Image: Civil Distris Note Civil District Or Secondary Ima						
(MCD) 1:2 Image: Consolidated City MILLFORD 475 Consolidated City Image: Consolidated City MILLFORD 475 Incorporated Place Incline Village 35100 Census Designated Place Incline Village 35100 Unified School District Secondary School District Secondary School District Secondary School District SYMBOL DESCRIPTION SYMBOL DESCRIPTION SYMBOL DESCRIPTION SYMBOL Interstate Image: Constance of the cons	(MCD) 1:2 DISCONTOWN 074 Consolidated City Incorporated Place 1:3 Davis 18100 Census Designated Place Incline Village 35100 Unified School District Secondary School District Secondary School District Secondary School District SYMBOL DESCRIPTION SYMBOL DESCRIPTION SYMBOL DESCRIPTION SYMBOL Interstate Interstate Interstate Interstate US. Highway Interstate Interstate Interstate VS. Highway Interstate Interstate Interstate VBT Trat.State-Pack Multitary Fort Belvoi Nater Highway Interstate Interstate Interstate VBT Trat.State-Pack Interstate Interstate Interstate VBT Trat.State-Pack Interstate Interstate Interstate <td>(MCD) 1:2 0000000 MILFORD 475 Consolidated City 0000000 MILFORD 475 Incorporated Place 1:3 Davis 18100 Census Designated Place Incline Village 35100 Unified School District 99965 Secondary School District 99965 Elementary School District 99965 District 0000000 US. Highway (2) State Highway (3) Other Road Manh In Water of Fere Military Fort Bolico (2) Named for State Park, Terreton Area (2) Named for State Park, Terreton Area (2) Property Line (2) (2) Nonviside Subject Area (2) Named for State Park, Terreton Area (2) Property Line (2) (2) Nonviside Subject Area (2) No</td> <td>(MCD) 1.2 0 0 0 0 0 0 MILFORD 475 Consolidated City 0 0 0 0 0 MILFORD 475 Incorporated Place Incline Village 35100 Unified School District 03370 Secondary School District 99965 Elementary School District 99965 Elementary School District 0 0 0 0 0 DESCRIPTION SYMBOL Increate 0 0 0 0 VS. Highway 0 0 0 Other Road March In Water Body 0 0 0 0 0 State Highway 0 0 0 0 Other Road March In Water Noad Nater In Water Noad 0 0 0 0 0 Water State Highway 0 0 0 0 0 Other Road Nater In Water Noad Nater In State Highway 0 0 0 0 0 0 State Highway 0 0 0 0 0 0 0 0 Pipeline or Noter, or Recreation Area Ridge or Fence Inset Area Property Line Outside Subject Area Noavstike Boondary Inset Area Noavstike Boondaries Sone 0 0 0 0 0 0 0 0 0 0 0 0 0 0 0 0 0 0 0</td> <td>(MCD) 1.2 Is to be a b b b b b b b b b b b b b b b b b</td> <td></td> <td></td> <td></td> <td></td> <td>NE 029</td> <td></td>	(MCD) 1:2 0000000 MILFORD 475 Consolidated City 0000000 MILFORD 475 Incorporated Place 1:3 Davis 18100 Census Designated Place Incline Village 35100 Unified School District 99965 Secondary School District 99965 Elementary School District 99965 District 0000000 US. Highway (2) State Highway (3) Other Road Manh In Water of Fere Military Fort Bolico (2) Named for State Park, Terreton Area (2) Named for State Park, Terreton Area (2) Property Line (2) (2) Nonviside Subject Area (2) Named for State Park, Terreton Area (2) Property Line (2) (2) Nonviside Subject Area (2) No	(MCD) 1.2 0 0 0 0 0 0 MILFORD 475 Consolidated City 0 0 0 0 0 MILFORD 475 Incorporated Place Incline Village 35100 Unified School District 03370 Secondary School District 99965 Elementary School District 99965 Elementary School District 0 0 0 0 0 DESCRIPTION SYMBOL Increate 0 0 0 0 VS. Highway 0 0 0 Other Road March In Water Body 0 0 0 0 0 State Highway 0 0 0 0 Other Road March In Water Noad Nater In Water Noad 0 0 0 0 0 Water State Highway 0 0 0 0 0 Other Road Nater In Water Noad Nater In State Highway 0 0 0 0 0 0 State Highway 0 0 0 0 0 0 0 0 Pipeline or Noter, or Recreation Area Ridge or Fence Inset Area Property Line Outside Subject Area Noavstike Boondary Inset Area Noavstike Boondaries Sone 0 0 0 0 0 0 0 0 0 0 0 0 0 0 0 0 0 0 0	(MCD) 1.2 Is to be a b b b b b b b b b b b b b b b b b					NE 029	
Incorporated Place ^{1,3} Cross Designated Place C(DP) 3 Unified School District Unified School District Secondary School District Elementary School District DESCRIPTION SYMBOL Interstate US. Highway 3 tate Highway Other Road Manh In Charles State Park, Product Linke State Highway Construct Secondary School District State Highway Construct Secondary State Highway Construct Secondary Construct Secondary C	Incorporated Place ^{1,3} Cross Designated Place C(DP) 3 Unified School District Unified School District Secondary School District Elementary School District DESCRIPTION Internate US. Highway Collect Road Month In Clacier Multury Clacier Multury Clacier Multury Clacier Multury Clacier Multury Clacier Multury Clacier Multury Clacier Multury Construction Reveal on State Park, Protection Reveal Noticide Subject Area Month In Clacier Propert Line Propert Line Noticide Boundary Testure Road MCD name denotes a false MCD. Ar ¹⁰ following a place name indicates that a false MCD boundaries coincide, the map shows the boundary symbol for only the highest-ranking of these boundaries. 1 A ¹⁰ following an MCD name denotes a false MCD. A ¹⁰ following a place name indicates that a false MCD boundaries coincide, the map shows the boundary symbol for only the highest-ranking of these boundaries. 1 A ¹⁰ following an MCD name denotes a false MCD. A ¹⁰ following a place name indicates that a false MCD boundaries coincide, the map shows the boundary symbol for only the highest-ranking of these boundaries. 1 A ¹⁰ following an MCD name denotes a false MCD. A ¹⁰ following a place name indicates that a false MCD boundaries coincide, the map shows the boundary symbol for only the highest-ranking of these boundaries. 1 A ¹⁰ following an MCD name denotes a false MCD. A ¹⁰ following a place name indicates that a false MCD boundaries to the place fill color.	Incorporated Place ^{1,3} Cross Designated Place C(DP) 3 Unified School District Unified School District Secondary School District Elementary School District DESCRIPTION STARED STARED ST	Incorporated Place ^{1,3} Cross Designated Place (CDP) 3 Unified School District Secondary School District Elementary School District DESCRIPTION SYMBOL Interstate US Highway State Highway Coller Road Marsh In Collection	Incorporated Place ^{1,3} Cross Designated Place Cross Designated Place Cross Designated Place Cross Designated Place Unified School District Secondary School District Elementary School District DESCRIPTION SYMBOL Interstate US. Highway Composed of the second of the seco	Ainor Civil Division MCD) ^{1,2}		00000	ο B	ristol	town 0748
Incorporated Place ^{1,3} Davis 18100 Cross Designated Place UNIfied School District UNIfied School District Secondary School District UNIfied School District UNIfied School District Elementary School District UNIfied School District UNIfied School District DESCRIPTION SYMBOL DESCRIPTION SYMBOL Interstate Image: Comparison of the school of the schoo	Incorporated Place ^{1,3} Cross Designated Place Cross Designated Place Cross P 3 Unified School District Unified School District Secondary School District Elementary School District CS. Highway CS.	Incorporated Place ^{1.3} Cross Designated Place CDP) ³ Unified School District Unified School District Secondary School District UNITO Secondary School District UNITO SYMBOL DESCRIPTION SYMBOL DESCRIPTION SYMBOL DESCRIPTION SYMBOL CS. Highway C2 S. Highway C3 Steam Poor Marsh Collegious Cash Collegi	Incorporated Place ^{1,3} Cross Designated Place (CDP) ³ Unified School District Unified School District Secondary School District Elementary School District DESCRIPTION SYMBOL Interstate U.S. Highway C.S. Highway	Incorporated Place ^{1.3} Cross Designated Place CDP) ³ Unified School District Unified School District Secondary School District UNIT CONSTRUCT SWITH COUNTY CD DISTRECTS WITH COUNTY CONSTRUCT SWITH COUNTY	Consolidated City		00000	• N	ЛІLF	ORD 475
Cenus Designated Place (CDP) 3 Incline Village 35100 Unified School District 99965 99965 Elementary School District 99965 Elementary School District 99965 DESCRIPTION SYMBOL Interstate • Value • Pleating Glader • Water Body • State Highway • • • Marsh In Glacier Willitary • Allitary • Pipeline or • Power Line • Numble of Rece • Inset Area • Wilding or Fence • Property Line • Oversible Boundary or Peature Not • Elsewhere Classified • Word Subjeoundary or Not De boundaries coincide, the map shows the boundary symbol for only the highest-ranking of these boundaries. 1 A' • 'following an MCD name denotes a false MCD. A ' • 'following a place name indicates that a false MCD saiss with the same name and FIPS code as the place; the false MCD label is not shown. 2 MCD boundaries are shown in the following states in which MCDs have func	Cenus Designated Place (CDP) 3 Incline Village 35100 Unified School District UNI 03370 Secondary School District 999655 Elementary School District 999655 DESCRIPTION SYMBOL Interstate Image: Comparison of the state pack of the state state pack of the state pack of the state pack of the state pack	Census Designated Place (CDP) 3 Incline Village 35100 Unified School District 03370 99965 Elementary School District 999665 Elementary School District 02220 DESCRIPTION SYMBOL DESCRIPTION Interstate Image: Comparison of the second of the seco	Census Designated Place Incline Village 35100 Unified School District UNI Secondary School District Support Elementary School District ELM DESCRIPTION SYMBOL DESCRIPTION Interstate Image: Comparison of Marsh Collection Like US. Highway Image: Comparison of Marsh Collection Like State Highway Image: Comparison of Marsh Collection Like Where Road Marsh In Glacier Aering Clacier Where Road Marsh In Glacier Fort Belvo Power Line Image: Collection Like Fort Belvo Property Line Image: Collection Like Nonvisible Boundary or Fence Image: Collection Like Image: Collection Like Image: Collection Like Image: Collection Like Where state, country, and/or MCD boundaries coincide, the map shows the boundary symbol for only the highest-ranking of these boundaries. Image: Collection Like Image: Collection Like 1 A ⁽ⁿ⁾ following an MCD mame denotes a false MCD. A ⁽ⁿ⁾ following a place name indicates that a false MCD exists with the same name and FIPS code as the place; the false MCD label is not shown. 2 2 MCD boundaries are shown in the following states in which MCDs have functionition in governments	Cenus Designated Place (CDP) 3 Incline Village 35100 Unified School District 99965 Secondary School District 99965 Elementary School District 99965 DESCRIPTION SYMBOL Interstate Image: Classic Classiclas Classic Classic Classic Classic Classic		2				
Unified School District Secondary School District School Seco	Unified School District UNI 03370 Secondary School District 99965 Elementary School District ELMO DESCRIPTION SYMBOL DESCRIPTION Interstate Image: Comparison of the symptom of the symp	Unified School District UNI 03370 Secondary School District SEC 999965 Elementary School District ELMO DESCRIPTION SYMBOL DESCRIPTION SYMBOL Interstate Image: Comparison of Marsh Ockelewice Sec U.S. Highway Image: Comparison of Marsh Ockelewice Sec State Highway Image: Comparison of Marsh Image: Comparison of Marsh State Highway Image: Comparison of Marsh Image: Comparison of Marsh With Tauk Stateway: Image: Comparison of Marsh Image: Comparison of Marsh Word Tauk Stateway: Image: Comparison of Marsh Image: Comparison of Marsh Pipeline or Image: Comparison of Marsh Image: Comparison of Marsh Pipeline or Image: Comparison of Marsh Image: Comparison of Marsh Normitable Boundary or of Pence Image: Comparison of Marsh Image: Comparison of Marsh Vorreitare Note Elsewhere Classified Image: Comparison of Marsh Image: Comparison of Marsh Vere state, county, and/or MCD boundaries coincide, the map shows the boundary symbol for only the highest-ranking of these boundaries. Image: Comparison of Marsh 1 A 1° following an MCD name denotes a false MCD. A 1° following a place name indicates that a	Unified School District UNI 03370 Secondary School District SEC 99965 Elementary School District ELM2 02220 DESCRIPTION SYMBOL DESCRIPTION Interstate Image: Comparison of Marsh Obligenoles with Obligenoles with State Highway Obligenoles with Obligenoles with State Highway Image: Comparison of Marsh U.S. Highway Image: Comparison of Marsh Obligenoles with Obligenoles with State Highway Image: Comparison of Marsh U.S. Highway Image: Comparison of Marsh Image: Comparison of Marsh Image: Comparison of Comparison of Marsh U.S. Highway Image: Comparison of Marsh Image: Comparison of Marsh Image: Comparison of Marsh Williary Image: Comparison of Marsh Image: Comparison of Marsh Image: Comparison of Marsh Pipeline or Power Line Image: Comparison of Marsh Image: Comparison of Marsh Image: Comparison of Marsh Where state, county, and/or MCD boundaries coincide, the map shows the boundary symbol for only the highest-ranking of these boundaries. Image: Comparison of Marsh 1 A ^{+ o+} following an MCD name denotes a false MCD. A ^{+ o+} following a place name indicates that a false MCD exists with the same name and PIPS code as the place; the false MCD label is on shown. 2 MCD boundaries are shown in	Unified School District UNI 03370 Secondary School District 99965 Elementary School District 02220 DESCRIPTION SYMBOL DESCRIPTION SYMBOL Interstate Image: Comparison of Marsh Obegenoles Sec Obegenoles Sec U.S. Highway Image: Comparison of Marsh Obegenoles Sec Obegenoles Sec U.S. Highway Image: Comparison of Marsh Obegenoles Sec Obegenoles Sec U.S. Highway Image: Comparison of Marsh Image: Comparison of Marsh Obegenoles Sec U.S. Highway Image: Comparison of Marsh Image: Comparison of Marsh Image: Comparison of Marsh U.S. Highway Image: Comparison of Marsh Image: Comparison of Marsh Image: Comparison of Marsh Withing: Wakeway of Ferry Image: Comparison of Marsh Image: Comparison of Marsh Image: Comparison of Marsh Pipeline or Image: Comparison of Marsh Image: Comparison of Marsh Image: Comparison of Marsh Image: Comparison of Marsh Norrisolde Boundary or Feature Not Image: Comparison of MCD Doundaries coincide, the map shows the boundary symbol for only the highest-ranking of these boundaries. Image: Comparison of Marsh 1 A ^{+ o+} following an MCD na	ncorporated Place ¹	,3		L	Javis	18100
Unified School District UN 03370 Secondary School District 999955 Elementary School District ELM 022200 DESCRIPTION SYMBOL DESCRIPTION SYMBOL Interstate Image: Comparison of the second of the	Unified School District UNI 03370 Secondary School District 99965 Elementary School District DESCRIPTION SYMBOL DESCRIPTION Interstate Image: Comparison of the symptome of	Unified School District UNI 03370 Secondary School District SEC 999965 Elementary School District ELMO DESCRIPTION SYMBOL DESCRIPTION SYMBOL Interstate Image: Comparison of Marsh Colored Colo	Unified School District UNI 03370 Secondary School District SEC 99965 Elementary School District ELM2 DESCRIPTION SYMBOL DESCRIPTION SYMBOL Interstate Image: Comparison of Marsh Octogenodes were obligenodes were state Highway Image: Comparison of Marsh Octogenodes were obligenodes were proved to the Comparison of Marsh VD Trail Stainway: Image: Comparison of Marsh Image: Comparison of Marsh Image: Comparison of Marsh Raiload Image: Comparison of Marsh Image: Comparison of Marsh Image: Comparison of Marsh Image: Comparison of Marsh Raiload Image: Comparison of Marsh Image: Comparison of Marsh Image: Comparison of Marsh Image: Comparison of Marsh Pipeline or Image: Comparison of Marsh Image: Comparison of Marsh Image: Comparison of Marsh Image: Comparison of Marsh Nonvisible Boundary or Feature Not Elsewhere Classified Image: Comparison of Marsh Image: Comparison of Marsh Image: Comparison of Marsh 1 A 1° following an MCD name denotes a false MCD. A 1° following a place name indicates that a false MCD exists with the same name and PIPS code as the place; the false MCD label is on shown. MCD boundaries are shown in the following states in which MCDs have functioning governments: Connecticut, Maine, Masaschuse	Unified School District UNI 03370 Secondary School District 99965 Elementary School District 02220 DESCRIPTION SYMBOL Interstate Image: Comparison of the second of th	Census Designated Plac CDP) ³	e		Ir	icline Vi	llage 35100
Secondary School District Elementary School District DESCRIPTION SYMBOL DESCRIPTION SYMBOL DESCRIPTION SYMBOL Linerstate Collegization State Flighway Collegization State State Flighway Collegization State State Flighway Collegization State	Secondary School District Elementary School District DESCRIPTION SYMBOL Interstate DESCRIPTION SYMBOL Interstate Other Road Manch In Clacier Description Clacier Clacier Clacier Clacier Description Clacier Clacier Description Clacier Description Clacie	Secondary School District Elementary School District DESCRIPTION SYMBOL Interstate OESCRIPTION SYMBOL Interstate March In Glacier Water Body Clack Bering Glace Water Body March In Glacier Water State Park, Stateway State Highway Glacier Water State Park, Stateway State Highway Glacier Water State Park, Stateway State Fory Nilitary Forst, or Recration Area Property Line Norvisible Boundary or Feature Not Elsewhere Classified Where state, county, and/or MCD boundaries coincide, the map shows the boundary symbol for only the highest-ranking of these boundaries. A 'o' following an MCD name denotes a false MCD. A 'o' following a place name indicates that a false MCD exists with the same name and FIPS code as the place; the false MCD label is not shown. A 'o' following are shown in the following states in which MCDs have functioning governments: Connecticut, Maine, Massachusetts, Michigan, Minnesota, New Hampshire, New York, Pennsylvania, Rhode Island, Vermont, and Wisconsin. Place label color correlates to the place fill color. Second State Park Second Stat	Secondary School District Elementary School District DESCRIPTION SYMBOL Interstate OESCRIPTION SYMPONION Interstate Subject Interstate OESCRIPTION SYMPONION Interstate Intersta	Secondary School District Elementary School District DESCRIPTION SYMBOL Interstate DESCRIPTION SYMBOL Interstate DESCRIPTION StatePark Interstate DESCRIPTION DESCRIPTION StatePark Interstate DESCRIPTION DESCRIPT					UNI	
Secondary School District 99965 Elementary School District ELM DESCRIPTION SYMBOL Interstate Image: Comparison of the state	Secondary School District 99965 Elementary School District ELM 02220 DESCRIPTION SYMBOL DESCRIPTION SYMBOL Interstate Image: Comparison of the second of the	Secondary School District 99965 Elementary School District ELM DESCRIPTION SYMBOL Interstate Image: Comparison of the second state and the second state	Secondary School District 99965 Elementary School District ELM 02220 DESCRIPTION SYMBOL Interstate Image: Construct Structure Structu	Secondary School District 99965 Elementary School District ELM 02220 DESCRIPTION SYMBOL Interstate Image: Comparison of the second	Similar School Dist					
Elementary School District 02220 DESCRIPTION SYMBOL DESCRIPTION SYMBOL Interstate Water Body Pleadant Lake Swamp or Marsh Oblefinicke Swams State Highway Inset Area Subtem R Inset Area Nonvisible Boundary Property Line Outside Subject Area Nonvisible Boundary State Highest-ranking of these boundaries. A ' ° ' following an MCD boundaries coincide, the map shows the boundary symbol for only the highest-ranking of these boundaries. A ' ° ' following an MCD name denotes a false MCD. A ' ° ' following a place name indicates that a false MCD exists with the same name and FIPS code as the place; the false MCD label is not shown. MCD boundaries are shown in the following states in which MCDs have functioning governments: Connecticut, Maine, Massachusetts, Michigan, Minnesota, New Hampshire, New Jersey, New York, Pennsylvania, Rhode Island, Vermont, and Wisconsin. Place label color correlates to the place fill color. OOL DISTRICTS WITHIN COUNTY COOL DISTRICTS WITHIN COUNTY OOLD DISTRICTS WITHIN COUNTY OOLD DISTRICTS WITHIN COUNTY OOLD DISTRICTS WITHIN COUNTY	DESCRIPTION SYMBOL DESCRIPTION SYMBOL Interstate Pleading Lake Swamp or Marsh Colefficicle Suid State Highway Swamp or Marsh Colefficicle Suid Marsin to Glacier Bering Gladier Water Body Fort Belvici Aller, Walkway, or Ferry Military Fort Belvici Proset, or Recreation Area Yosemite NP Prover Line Inset Area Marsined Marsined Marsined Marsined Vorset or Feature Not Elsewhere Classified Where state, county, and/or MCD boundaries coincide, the map shows the boundary symbol for only the highest-ranking of these boundaries. 1 A 'o' following a place name indicates that a false MCD axis with the same name and FIPS code as the place; the false MCD label is not shown. 2 MCD boundaries are shown in the following states in which MCDs have functioning governments: Connecticut, Maine, Massachusetts, Michigan, Minnesota, New Hampshire, New Jersey, New York, Pennsylvania, Rhode Island, Vermont, and Wisconsin.	DESCRIPTION SYMBOL DESCRIPTION SYMBOL Interstate Water Body Ploadant Like Swamp or Marsh Odedgenokee Swamp or Marsh Odedgenokee Swamp or Marsh Substance Swamp or Marsh Odedgenokee Swamp or Marsh Swamp or Marsh Odedgenokee Swamp or Marsh Swamp or Marsh Odedgenokee Swamp or Marsh Swamp or Marsh Odedgenokee Swamp or Marsh Bering Glacie Water Highway Inset Area State Park, and an State Park, and an State Park, and and an State Park, and and an State Park, and and and and and and and and and and	DESCRIPTION SYMBOL DESCRIPTION SYMBOL Interstate Image: Control of the state of the stat	DESCRIPTION SYMBOL DESCRIPTION SYMBOL Interstate Water Body Pleasing Labs Swamp or Marsh Oldefendee Swith State Highway Swamp or Marsh Oldefendee Swith Bering Glacie Water Body Pleasing Labs Swamp or Marsh Oldefendee Swith State Highway Marsh In Glacier Bering Glacie Water Sairway, and Ferry Marsh In Glacier Bering Glacie Work Line Fort Bolvo Water Sairway, and Ferry Marsh In Southern BR National or State Park, Forest, or Recreation Area Yosemite NI Property Line Nonvisible Boundary or Feature NO Property Line Outside Subject Area Where state, county, and/or MCD boundaries coincide, the map shows the boundary symbol for only the highest-ranking of these boundaries. A ' a' following an MCD name denotes a false MCD. A 'a' following a place name indicates that a false MCD exists with the same name and FIPS code as the place; the false MCD label is not shown. MCD boundaries are shown in the following states in which MCDs have functioning governments: Connectuct, Maine, Massachusetts, Michigan, Minnesota, New Hampshire, New Jersey, New York, Pennsylvania, Rhode Island, Vermont, and Wisconsin. Place label color correlates to the place fill col	Secondary School D	istrict		9	9965	
Interstate Interstate Water Body Pleasant Lake US. Highway 3 Swamp or Marsh Oblefenokee Swamp State Highway 3 Glacier Bering Glacier Other Road Mush La Glacier Fort Belvoi AVD Trail, Sairway, Alley, Walkway, or Ferry Military Fort Belvoi Raiload Southern RR National or State Park, Forest, or Recreation Area Yoseinjté NP Pipeline or Power Line Inset Area A Property Line Outside Subject Area A Nonvisible Boundary or Feature NM Outside Subject Area A Nonvisible Boundary or Feature NM Fort Belvoi A A 'o ' following an MCD name denotes a false MCD. A 'o ' following a place name indicates are shown in the following states in which MCDs have functionin governments: Connecticut, Maine, Massachusetts, Michigan, Minnesota, New Hampshire, New Jersey, New York, Pennsylvania, Rhode Island, Vermont, and Wisconsin. 3 Place label color correlates to the place fill color. Place label color correlates to the place fill color.	Interstate Interstate Interstate Interstate Interstate Interstate U.S. Highway Image: Swamp or Marsh Image: Okagenokes Swamp or Marsh Image: Okagenokes Swamp or Marsh Image: Okagenokes Swamp or Marsh State Highway Image: Okagenokes Swamp or Marsh Image: Okagenokes Swamp or Marsh Image: Okagenokes Swamp or Marsh Other Road Image: Marsh La Glacier Image: Bering Glacier Other Road Image: Okagenokes Swamp or Marsh Image: Fort Belvoi AND Trail, Satrway, Image: Okagenokes Swamp or Marsh Image: Fort Belvoi Raiload Image: Swamp or Marsh Image: Fort Belvoi Raiload Image: Swamp or Marsh Image: Fort Belvoi Pipeline or Image: Swamp or Marsh Image: Fort Belvoi Property Line Image: Image	Interstate Image: State Body Pleasant Lak U.S. Highway Image: State Highway Image: St	Interstate Image: Construct Support U.S. Highway Image: Construct Support State Highway Image: Construct Support Other Road Image: Construct Support Other Road Image: Construct Support Other Road Image: Construct Support Alter, Walkway, or Ferry Image: Construct Support Raiload Image: Construct Support Pipeline or Image: Construct Support Power Line Image: Construct Support Ridge or Fence Image: Construct Support Property Line Image: Construct Support Vorser Classified Image: Construct Support Where state, county, and/or MCD boundaries coincide, the map shows the boundary symbol for only the highest-ranking of these boundaries. 1 A 'o' following an MCD name denotes a false MCD. A 'o' following a place name indicates that a false MCD exists with the same name and FIPS code as the place; the false MCD label is not shown. 2 MCD boundaries are shown in the following states in which MCDs have functioning governments: Connecticut, Maine, Massachusetts, Michigan, Minnesota, New Hampshire, New Jersey, New York, Pennsylvania, Rhode Island, Vermont, and Wisconsin. 3 Place label color correlates to the place fill color.	Interstate Image: Construct State Body Pleasent Lake U.S. Highway Image: Construct State Body Image: Construct State Body Image: Construct State Body State Highway Image: Construct State Body Image: Construct State Body Image: Construct State Body Image: Construct State Body Other Road Image: Construct State Body Image: Construct State Body Image: Construct State Body Image: Construct State Body Attemport Image: Construct State Body Image: Construct State Body Image: Construct State Body Image: Construct State Body Pipeline or Image: Construct State Body Image: Construct State Body Image: Construct State Body Image: Construct State Body Property Line Image: Construct State Body Image	Elementary School I	District				
U.S. Highway -2 Swamp or Marsh Okafenokee Sura State Highway -3 Galacier Bering Glacier Bering Glacier Amoth In Glacier Fort Belvoi Attended Marsh In Glacier Fort Belvoi Attended Sura State Park, Forts or Recreation Area Property Line Inset Area A Ridge or Fence Inset Area A Ridge or Fence Inset Area A Nonvisible Boundary or Ferry Outside Subject Area A Nonvisible Boundary or Ferry Outside Subject Area A Nonvisible Boundary Subject Area A State Classified A Outside Subject Area A Nonvisible Boundary Subject Area A Nove Hampshire, New Jersey, New York, Pennsylvania, Rhode Island, Vermont, and Wisconsin. 3 Place label color correlates to the place fill color. Subject And Subject And Subject And Subject Area A Outside Subject Area A Subject Area A Subject Area A Subject Area A Subject Area A Subject Area A Subject A	U.S. Highway -2 - Swamp or Marsh Okafenokee Swa State Highway -3 - Glacier Bering Glacier Other Road Marsh Ln Glacier Bering Glacier Atty Datal, Satrway, Aley, Walkway, or Ferry - Military Forest, or Recreation Area Pipeline or Power Line - Inset Area A Ridge or Fence - Inset Area A Ridge or Fence - Outside Subject Area Nonvisible Boundary or Feature Not Elsewhere Classified Where state, county, and/or MCD boundaries coincide, the map shows the boundary symbol for only the highest-ranking of these boundaries. 1 A 'o' following an MCD name denotes a false MCD. A 'o' following a place name indicates that a false MCD exists with the same name and FIPS code as the place; the false MCD label is not shown. 2 MCD boundaries are shown in the following states in which MCDs have functionin governments: Connecticut, Maine, Massachusetts, Michigan, Minnesota, New Hampshire, New Jersey, New York, Pennsylvania, Rhode Island, Vermont, and Wisconsin. 3 Place label color correlates to the place fill color.	U.S. Highway -2 Swamp or Marsh Okofenokee Swi State Highway -3 Glacier Bering Claice Other Road Marsh In Glacier Bering Claice AVD Trail, Stairway, Alley, Walkway, or Ferry Military Forst, or Recreation Area Pipeline or Power Line Inset Area Area Ridge or Fence Inset Area Area Nonvisible Boundary or Feature Not Elsewhere Classified Outside Subject Area Where state, county, and/or MCD boundaries coincide, the map shows the boundary symbol for only the highest-ranking of these boundaries. 1 A 'o' following an MCD name denotes a false MCD. A 'o' following a place name indicates that a false MCD exists with the same name and FIPS code as the place; the false MCD babel is not shown. 2 MCD boundaries are shown in the following states in which MCDs have functionin governments: Connecticut, Maine, Massachusetts, Michigan, Minnesota, New Hampshire, New Jersey, New York, Pennsylvania, Rhode Island, Vermont, and Wisconsin. 3 Place label color correlates to the place fill color.	U.S. Highway -2 Swamp or Marsh Okofenokes Swamp or Marsh Okofenokes Swamp or Marsh Okofenokes Swamp or Marsh Cokofenokes Swamp or Marsh II Okofenokes Swamp or Marsh III Okofenokes Swamp or Marsh IIII Okofenokes Swamp or Marsh IIIIIIIIIIIIIIIIIIIIIIIIIIIIIIIIIIII	U.S. Highway -2 Swamp or Marsh Colored Swamp or Swamp or Swamp or Swamp or Swamp or Colored Swamp or Colored Swamp or Swamp or Swamp or Colored Swamp or Colored Swamp or Colored Swamp or Colored Swamp or Swamp or Swamp or Swamp or Swamp or Colored Swamp or Colored Swamp or Sw	DESCRIPTION	<u>SYMBOL</u>		DESCRIPT	TION	<u>SYMBOL</u>
Swamp or Marsh Conservation of the second of	Swamp or Marsh Conservation of the second state Highway State Highway Dther Road Marsh In Glacier Bering Glacier WD Trail, Stairway, Wey, Walkewy, or Perry Marsh Glacier Wational or State Park, Forest, or Recreation Area Property Line Property Line Property Line Property Line Nonvisible Boundary or Feature Non State Highway Where state, county, and/or MCD boundaries coincide, the map shows the boundary symbol for only the highest-ranking of these boundaries. 1 A ' ° ' following an MCD name denotes a false MCD. A ' ° ' following a place name indicates that a false MCD exists with the same name and FIPS code as the place; the false MCD boundaries are shown in the following states in which MCDs have functionin governments: Connecticut, Maine, Massachusetts, Michigan, Minnesota, New Hampshire, New Jersey, New York, Pennsylvania, Rhode Island, Vermont, and Wisconsin. 3 Place label color correlates to the place fill color. South Structs WITHIN COUNTY CODE NAME	Swamp or Marsh Clevelocke Swamp or Marsh Cle	Swamp or Marsh Concentration of the second state state of the second state state of the second state state second state state state and the second state state state and the second state state state state and the second state	Swamp or Marsh Clear Control of C				Water Body		Pleasánt Láke
State Highway	State Highway	State Highway Gher Road Marsh In Glacier Bering Glace AWD Trail, Stateway, Aller, Walkway, or Ferry Raiload Multitary Southern RR National or State Park, Prest, or Recreation Area Yopsemite NI Property Line Nonvisible Boundary or Feature Not Elsewhere Classified Where state, county, and/or MCD boundaries coincide, the map shows the boundary symbol for only the highest-ranking of these boundaries. 1 A 'o' following an MCD name denotes a false MCD. A 'o' following a place name indicates that a false MCD exists with the same name and FIPS code as the place; the false MCD label is not shown. 2 MCD boundaries are shown in the following states in which MCDs have functionin governments: Connecticut, Maine, Massachusetts, Michigan, Minnesota, New Hampshire, New Jersey, New York, Pennsylvania, Rhode Island, Vermont, and Wisconsin. 3 Place label color correlates to the place fill color.	State Highway Other Road Marsh Ln Glacier Pering Glacie Glacier Power Line Ridge or Ferce Ridge or Ferce Ridge or Ferce Nonvisible Boundary or Feature Not Elsewhere Classified Where state, county, and/or MCD boundaries coincide, the map shows the boundary symbol for only the highest-ranking of these boundaries. 1 A 'o' following an MCD name denotes a false MCD. A 'o' following a place name indicates that a false MCD exists with the same name and FIPS code as the place; the false MCD label is not shown. 2 MCD boundaries are shown in the following states in which MCDs have functionin governments: Connecticut, Maine, Massachusetts, Michigan, Minnesota, New Hampshire, New Jersey, New York, Pennsylvania, Rhode Island, Vermont, and Wisconsin. 3 Place label color correlates to the place fill color.	State Highway	J.S. Highway			Swamp or Ma	ursh	Ökefenőkee Swai
Other Road	Other Road	Other Road	Other Road	Other Road	state Highway					raaaaaaa
Raiload Southern RR Pipeline or Inset Area Power Line Inset Area Ridge or Fence Inset Area Property Line Outside Subject Area Nonvisible Boundary Outside Subject Area Where state, county, and/or MCD boundaries coincide, the map shows the boundary symbol for only the highest-ranking of these boundaries. 1 A 'o ' following an MCD name denotes a false MCD. A 'o ' following a place name indicates that a false MCD exists with the same name and FIPS code as the place; the false MCD boundaries are shown in the following states in which MCDs have functionin governments: Connecticut, Maine, Massachusetts, Michigan, Minnesota, New Hampshire, New Jersey, New York, Pennsylvania, Rhode Island, Vermont, and Wisconsin. 3 Place label color correlates to the place fill color.	Ratioad Southern RR Pipeline or Inset Area Power Line Inset Area Ridge or Fence Inset Area Property Line Outside Subject Area Nonvisible Boundary Outside Subject Area Where state, county, and/or MCD boundaries coincide, the map shows the boundary symbol for only the highest-ranking of these boundaries. 1 A 'o ' following an MCD name denotes a false MCD. A 'o ' following a place name indicates that a false MCD exists with the same name and FIPS code as the place; the false MCD boundaries are shown in the following states in which MCDs have functionin governments: Connecticut, Maine, Massachusetts, Michigan, Minnesota, New Hampshire, New Jersey, New York, Pennsylvania, Rhode Island, Vermont, and Wisconsin. 3 Place label color correlates to the place fill color.	Raiload	Raiload	Raiload Image: Southern RR Pipeline or Image: Southern RR Power Line Image: Southern RR Ridge or Fence Image: Southern RR Property Line Image: Southern RR Nonvisible Boundary Outside Subject Area Nonvisible Boundary Image: Southern RR Vorestate Image: Southern RR Nonvisible Boundary Image: Southern RR Vorestate Image: Southern RR Nonvisible Boundary Image: Southern RR Vorestate Image: Southern RR Nonvisible Boundary Image: Southern RR Vorestate Image: Southern RR Nonvisible Boundary Image: Southern RR Vorestate Image: Southern RR Nonvisible Boundary Image: Southern RR Vorestate Outside Subject Area Wore state: Soundary Outside Subject Area Wore state: County, and/or MCD boundaries coincide, the map shows the boundary symbol for only the highest-ranking of these boundaries. 1 A 'o' following an MCD name denotes a false MCD. A 'o' following a place name indicates that a false MCD label is not shown. 2 MCD boundaries are shown in the following states in which MCDs have functioning overnments: Connecticut	Other Road	Marsh	n Ln	Glacier		Bering Glacier
Raiload Southem RR Pipeline or Power Line National or State Park. Forest, or Recreation Area Yosemjté NP Ridge or Fence Inset Area A Property Line Outside Subject Area A Nonvisible Boundary or Feature Not Outside Subject Area A Where state, county, and/or MCD boundaries coincide, the map shows the boundary symbol for only the highest-ranking of these boundaries. I 1 A 'o' following an MCD name denotes a false MCD. A 'o' following a place name indicates that a false MCD exists with the same name and FIPS code as the place; the false MCD label is not shown. 2 MCD boundaries are shown in the following states in which MCDs have functionin governments: Connecticut, Maine, Massachusetts, Michigan, Minnesota, New Hampshire, New Jersey, New York, Pennsylvania, Rhode Island, Vermont, and Wisconsin. 3 Place label color correlates to the place fill color.	Raiload Southem RR Pipeline or Power Line National or State Park. Forest, or Recreation Area Yopemyté NP Ridge or Fence Inset Area A Property Line Outside Subject Area A Nonvisible Boundary or Feature Not Outside Subject Area A Where state, county, and/or MCD boundaries coincide, the map shows the boundary symbol for only the highest-ranking of these boundaries. I 1 A 'o ' following an MCD name denotes a false MCD. A 'o ' following a place name indicates that a false MCD exists with the same name and FIPS code as the place; the false MCD label is not shown. 2 MCD boundaries are shown in the following states in which MCDs have functionin governments: Connecticut, Maine, Massachusetts, Michigan, Minnesota, New Hampshire, New Jersey, New York, Pennsylvania, Rhode Island, Vermont, and Wisconsin. 3 Place label color correlates to the place fill color.	Raiload Southem RR Pipeline or Power Line National or State Park, Forest, or Recreation Area Yopernite NI Ridge or Fence Inset Area A Property Line Outside Subject Area A Nonvisible Boundary or Feature Not Outside Subject Area A Where state, county, and/or MCD boundaries coincide, the map shows the boundary symbol for only the highest-ranking of these boundaries. I 1 A 'o ' following an MCD name denotes a false MCD. A 'o ' following a place name indicates that a false MCD exists with the same name and FIPS code as the place; the false MCD label is not shown. 2 MCD boundaries are shown in the following states in which MCDs have functioning governments: Connecticut, Maine, Massachusetts, Michigan, Minnesota, New Hampshire, New Jersey, New York, Pennsylvania, Rhode Island, Vermont, and Wisconsin. 3 Place label color correlates to the place fill color.	Raiload	Raiload Southem RR Pipeline or Power Line National or State Park, Forest, or Recreation Area Yopemjté NI Ridge or Fence Inset Area A Property Line Outside Subject Area A Nonvisible Boundary or Feature Not Outside Subject Area A Where state, county, and/or MCD boundaries coincide, the map shows the boundary symbol for only the highest-ranking of these boundaries. I 1 A 'o ' following an MCD name denotes a false MCD. A 'o ' following a place name indicates that a false MCD exists with the same name and FIPS code as the place; the false MCD label is not shown. 2 MCD boundaries are shown in the following states in which MCDs have functioning governments: Connecticut, Maine, Massachusetts, Michigan, Minnesota, New Hampshire, New Jersey, New York, Pennsylvania, Rhode Island, Vermont, and Wisconsin. 3 Place label color correlates to the place fill color.				Military		Fort Belvoir
Pipeline or Power Line Forest, or Recreation Area Inset Area Ridge or Fence Inset Area A Property Line Outside Subject Area A Nonvisible Boundary or Feature Not Elsewhere Classified Outside Subject Area A Where state, county, and/or MCD boundaries coincide, the map shows the boundary symbol for only the highest-ranking of these boundaries. I 1 A 'o' following an MCD name denotes a false MCD. A 'o' following a place name indicates that a false MCD exists with the same name and FIPS code as the place; the false MCD label is not shown. 2 MCD boundaries are shown in the following states in which MCDs have functionin governments: Connecticut, Maine, Massachusetts, Michigan, Minnesota, New Hampshire, New Jersey, New York, Pennsylvania, Rhode Island, Vermont, and Wisconsin. 3 Place label color correlates to the place fill color.	Pipeline or Power Line Inset Area A Ridge or Fence Inset Area A Property Line Outside Subject Area A Nonvisible Boundary or Feature Not Elsewhere Classified Inset Area A Where state, county, and/or MCD boundaries coincide, the map shows the boundary symbol for only the highest-ranking of these boundaries. I A 'o' following an MCD name denotes a false MCD. A 'o' following a place name indicates that a false MCD exists with the same name and FIPS code as the place; the false MCD label is not shown. 2 MCD boundaries are shown in the following states in which MCDs have functionin governments: Connecticut, Maine, Massachusetts, Michigan, Minnesota, New Hampshire, New Jersey, New York, Pennsylvania, Rhode Island, Vermont, and Wisconsin. 3 Place label color correlates to the place fill color.	Pipeline or Power Line Power Line Inset Area Inset Are	Pipeline or Power Line Property Line Proper	Pipeline or Power Line Forest, or Recreation Area Inset Area Ridge or Fence Inset Area A Property Line Outside Subject Area A Nonvisible Boundary or Feature Not Elsewhere Classified A Where state, county, and/or MCD boundaries coincide, the map shows the boundary symbol for only the highest-ranking of these boundaries. I 1 A 'o' following an MCD name denotes a false MCD. A 'o' following a place name indicates that a false MCD exists with the same name and FIPS code as the place; the false MCD label is not shown. 2 MCD boundaries are shown in the following states in which MCDs have functioning governments: Connecticut, Maine, Massachusetts, Michigan, Minnesota, New Hampshire, New Jersey, New York, Pennsylvania, Rhode Island, Vermont, and Wisconsin. 3 Place label color correlates to the place fill color.		Souther	m RR	National or State	Park,	Vocomit- ND
Inset Area A Property Line Outside Subject Area Nonvisible Boundary or Feature Not Elsewhere Classified Outside Subject Area Where state, county, and/or MCD boundaries coincide, the map shows the boundary symbol for only the highest-ranking of these boundaries. 1 1 A 'o' following an MCD name denotes a false MCD. A 'o' following a place name indicates that a false MCD exists with the same name and FIPS code as the place; the false MCD label is not shown. 2 2 MCD boundaries are shown in the following states in which MCDs have functionin governments: Connecticut, Maine, Massachusetts, Michigan, Minnesota, New Hampshire, New Jersey, New York, Pennsylvania, Rhode Island, Vermont, and Wisconsin. 3 Place label color correlates to the place fill color. COL DISTRICTS WITHIN COUNTY E CODE MAME 00011 Broken Bow Public Schools	Inset Area A Property Line Outside Subject Area Nonvisible Boundary or Feature Not Elsewhere Classified Outside Subject Area Where state, county, and/or MCD boundaries coincide, the map shows the boundary symbol for only the highest-ranking of these boundaries. 1 1 A 'o' following an MCD name denotes a false MCD. A 'o' following a place name indicates that a false MCD exists with the same name and FIPS code as the place; the false MCD label is not shown. 2 2 MCD boundaries are shown in the following states in which MCDs have functionin governments: Connecticut, Maine, Massachusetts, Michigan, Minnesota, New Hampshire, New Jersey, New York, Pennsylvania, Rhode Island, Vermont, and Wisconsin. 3 Place label color correlates to the place fill color.	Ridge or Fence Inset Area Property Line Outside Subject Area Nonvisible Boundary or Feature Not Outside Subject Area Where state, county, and/or MCD boundaries coincide, the map shows the boundary symbol for only the highest-ranking of these boundaries. 1 A 'o' following an MCD name denotes a false MCD. A 'o' following a place name indicates that a false MCD exists with the same name and FIPS code as the place; the false MCD label is not shown. 2 MCD boundaries are shown in the following states in which MCDs have functionin governments: Connecticut, Maine, Massachusetts, Michigan, Minnesota, New Hampshire, New Jersey, New York, Pennsylvania, Rhode Island, Vermont, and Wisconsin. 3 Place label color correlates to the place fill color. COL DISTRICTS WITHIN COUNTY E CODE MAME 00011 Broken Bow Public Schools	Ridge or Fence Inset Area Property Line Outside Subject Area Nonvisible Boundary or Feature Not Outside Subject Area Where state, county, and/or MCD boundaries coincide, the map shows the boundary symbol for only the highest-ranking of these boundaries. 1 A 'o' following an MCD name denotes a false MCD. A 'o' following a place name indicates that a false MCD exists with the same name and FIPS code as the place; the false MCD label is not shown. 2 MCD boundaries are shown in the following states in which MCDs have functionin governments: Connecticut, Maine, Massachusetts, Michigan, Minnesota, New Hampshire, New Jersey, New York, Pennsylvania, Rhode Island, Vermont, and Wisconsin. 3 Place label color correlates to the place fill color.	Ridge or Fence Inset Area Property Line Outside Subject Area Nonvisible Boundary or Feature Not Outside Subject Area Where state, county, and/or MCD boundaries coincide, the map shows the boundary symbol for only the highest-ranking of these boundaries. 1 A 'o' following an MCD name denotes a false MCD. A 'o' following a place name indicates that a false MCD exists with the same name and FIPS code as the place; the false MCD label is not shown. 2 MCD boundaries are shown in the following states in which MCDs have functioning governments: Connecticut, Maine, Massachusetts, Michigan, Minnesota, New Hampshire, New Jersey, New York, Pennsylvania, Rhode Island, Vermont, and Wisconsin. 3 Place label color correlates to the place fill color.						
Property Line Outside Subject Area Nonvisible Boundary or Feature Not Elsewhere Classified Where state, county, and/or MCD boundaries coincide, the map shows the boundary symbol for only the highest-ranking of these boundaries. 1 1 A ' ° ' following an MCD name denotes a false MCD. A ' ° ' following a place name indicates that a false MCD exists with the same name and FIPS code as the place; the false MCD label is not shown. 2 MCD boundaries are shown in the following states in which MCDs have functionin governments: Connecticut, Maine, Massachusetts, Michigan, Minnesota, New Hampshire, New Jersey, New York, Pennsylvania, Rhode Island, Vermont, and Wisconsin. 3 Place label color correlates to the place fill color. OOL DISTRICTS WITHIN COUNTY E CODE MAME 00011	Property Line Outside Subject Area Nonvisible Boundary or Feature Not Elsewhere Classified Where state, county, and/or MCD boundaries coincide, the map shows the boundary symbol for only the highest-ranking of these boundaries. 1 1 A ' ° ' following an MCD name denotes a false MCD. A ' ° ' following a place name indicates that a false MCD exists with the same name and FIPS code as the place; the false MCD label is not shown. 2 MCD boundaries are shown in the following states in which MCDs have functionin governments: Connecticut, Maine, Massachusetts, Michigan, Minnesota, New Hampshire, New Jersey, New York, Pennsylvania, Rhode Island, Vermont, and Wisconsin. 3 Place label color correlates to the place fill color. OOL DISTRICTS WITHIN COUNTY E CODE MAME 00011	Property Line Outside Subject Area Nonvisible Boundary or Feature Not Elsewhere Classified Where state, county, and/or MCD boundaries coincide, the map shows the boundary symbol for only the highest-ranking of these boundaries. 1 A ' ° ' following an MCD name denotes a false MCD. A ' ° ' following a place name indicates that a false MCD exists with the same name and FIPS code as the place; the false MCD label is not shown. 2 MCD boundaries are shown in the following states in which MCDs have functionin governments: Connecticut, Maine, Massachusetts, Michigan, Minnesota, New Hampshire, New Jersey, New York, Pennsylvania, Rhode Island, Vermont, and Wisconsin. 3 Place label color correlates to the place fill color. OOL DISTRICTS WITHIN COUNTY E CODE MME 00011	Property Line Outside Subject Area Nonvisible Boundary or Feature Not Elsewhere Classified Where state, county, and/or MCD boundaries coincide, the map shows the boundary symbol for only the highest-ranking of these boundaries. 1 A ' ° ' following an MCD name denotes a false MCD. A ' ° ' following a place name indicates that a false MCD exists with the same name and FIPS code as the place; the false MCD label is not shown. 2 MCD boundaries are shown in the following states in which MCDs have functionin governments: Connecticut, Maine, Massachusetts, Michigan, Minnesota, New Hampshire, New Jersey, New York, Pennsylvania, Rhode Island, Vermont, and Wisconsin. 3 Place label color correlates to the place fill color. OOL DISTRICTS WITHIN COUNTY E CODE MME 00011 Broken Bow Public Schools	Property Line Outside Subject Area Nonvisible Boundary or Feature Not Elsewhere Classified Where state, county, and/or MCD boundaries coincide, the map shows the boundary symbol for only the highest-ranking of these boundaries. 1 A ' ° ' following an MCD name denotes a false MCD. A ' ° ' following a place name indicates that a false MCD exists with the same name and FIPS code as the place; the false MCD label is not shown. 2 MCD boundaries are shown in the following states in which MCDs have functionin governments: Connecticut, Maine, Massachusetts, Michigan, Minnesota, New Hampshire, New Jersey, New York, Pennsylvania, Rhode Island, Vermont, and Wisconsin. 3 Place label color correlates to the place fill color. OOL DISTRICTS WITHIN COUNTY E CODE MAME 00011				Inset Area		A
 Nonvisible Boundary or Feature Not Elsewhere Classified Where state, county, and/or MCD boundaries coincide, the map shows the boundary symbol for only the highest-ranking of these boundaries. 1 A ' ° ' following an MCD name denotes a false MCD. A ' ° ' following a place name indicates that a false MCD exists with the same name and FIPS code as the place; the false MCD label is not shown. 2 MCD boundaries are shown in the following states in which MCDs have functionin governments: Connecticut, Maine, Massachusetts, Michigan, Minnesota, New Hampshire, New Jersey, New York, Pennsylvania, Rhode Island, Vermont, and Wisconsin. 3 Place label color correlates to the place fill color. 	 Nonvisible Boundary or Feature Not Elsewhere Classified Where state, county, and/or MCD boundaries coincide, the map shows the boundary symbol for only the highest-ranking of these boundaries. A ' ° ' following an MCD name denotes a false MCD. A ' ° ' following a place name indicates that a false MCD exists with the same name and FIPS code as the place; the false MCD label is not shown. MCD boundaries are shown in the following states in which MCDs have functionin governments: Connecticut, Maine, Massachusetts, Michigan, Minnesota, New Hampshire, New Jersey, New York, Pennsylvania, Rhode Island, Vermont, and Wisconsin. Place label color correlates to the place fill color. 	 Nonvisible Boundary or Feature Not Elsewhere Classified Where state, county, and/or MCD boundaries coincide, the map shows the boundary symbol for only the highest-ranking of these boundaries. A 'o' following an MCD name denotes a false MCD. A 'o' following a place name indicates that a false MCD exists with the same name and FIPS code as the place; the false MCD label is not shown. MCD boundaries are shown in the following states in which MCDs have functioning governments: Connecticut, Maine, Massachusetts, Michigan, Minnesota, New Hampshire, New Jersey, New York, Pennsylvania, Rhode Island, Vermont, and Wisconsin. Place label color correlates to the place fill color. 	 Nonvisible Boundary or Feature Not Elsewhere Classified Where state, county, and/or MCD boundaries coincide, the map shows the boundary symbol for only the highest-ranking of these boundaries. 1 A ' ° ' following an MCD name denotes a false MCD. A ' ° ' following a place name indicates that a false MCD exists with the same name and FIPS code as the place; the false MCD label is not shown. 2 MCD boundaries are shown in the following states in which MCDs have functionin governments: Connecticut, Maine, Massachusetts, Michigan, Minnesota, New Hampshire, New Jersey, New York, Pennsylvania, Rhode Island, Vermont, and Wisconsin. 3 Place label color correlates to the place fill color. 	 Nonvisible Boundary or Feature Not Elsewhere Classified Where state, county, and/or MCD boundaries coincide, the map shows the boundary symbol for only the highest-ranking of these boundaries. A ' ° ' following an MCD name denotes a false MCD. A ' ° ' following a place name indicates that a false MCD exists with the same name and FIPS code as the place; the false MCD label is not shown. MCD boundaries are shown in the following states in which MCDs have functionin governments: Connecticut, Maine, Massachusetts, Michigan, Minnesota, New Hampshire, New Jersey, New York, Pennsylvania, Rhode Island, Vermont, and Wisconsin. Place label color correlates to the place fill color. 				Outside Subie	ect Area	
 or Feature Not Elsewhere Classified Where state, county, and/or MCD boundaries coincide, the map shows the boundary symbol for only the highest-ranking of these boundaries. 1 A ' ° ' following an MCD name denotes a false MCD. A ' ° ' following a place name indicates that a false MCD exists with the same name and FIPS code as the place; the false MCD label is not shown. 2 MCD boundaries are shown in the following states in which MCDs have functionin governments: Connecticut, Maine, Massachusetts, Michigan, Minnesota, New Hampshire, New Jersey, New York, Pennsylvania, Rhode Island, Vermont, and Wisconsin. 3 Place label color correlates to the place fill color. 	 or Feature Not Elsewhere Classified Where state, county, and/or MCD boundaries coincide, the map shows the boundary symbol for only the highest-ranking of these boundaries. 1 A ' ° ' following an MCD name denotes a false MCD. A ' ° ' following a place name indicates that a false MCD exists with the same name and FIPS code as the place; the false MCD label is not shown. 2 MCD boundaries are shown in the following states in which MCDs have functionin governments: Connecticut, Maine, Massachusetts, Michigan, Minnesota, New Hampshire, New Jersey, New York, Pennsylvania, Rhode Island, Vermont, and Wisconsin. 3 Place label color correlates to the place fill color. 	 OCL DISTRICTS WITHIN COUNTY COOL DISTRICTS WITHIN COUNTY COOL DISTRICTS WITHIN COUNTY COOL DISTRICTS WITHIN COUNTY COOL DISTRICTS WITHIN COUNTY CODE NAME 	 OCL DISTRICTS WITHIN COUNTY COOL DISTRICTS WITHIN COUNTY COOL DISTRICTS WITHIN COUNTY COOL DISTRICTS WITHIN COUNTY COOL DISTRICTS WITHIN COUNTY CODE NAME 	 OCL DISTRICTS WITHIN COUNTY COOL DISTRICTS WITHIN COUNTY COOL DISTRICTS WITHIN COUNTY COOL DISTRICTS WITHIN COUNTY COOL DISTRICTS WITHIN COUNTY CODE NAME 	Nonvisible Boundary			oubje	u	
 boundary symbol for only the highest-ranking of these boundaries. 1 A ' ° ' following an MCD name denotes a false MCD. A ' ° ' following a place name indicates that a false MCD exists with the same name and FIPS code as the place; the false MCD label is not shown. 2 MCD boundaries are shown in the following states in which MCDs have functionin governments: Connecticut, Maine, Massachusetts, Michigan, Minnesota, New Hampshire, New Jersey, New York, Pennsylvania, Rhode Island, Vermont, and Wisconsin. 3 Place label color correlates to the place fill color. 	 boundary symbol for only the highest-ranking of these boundaries. 1 A ' ° ' following an MCD name denotes a false MCD. A ' ° ' following a place name indicates that a false MCD exists with the same name and FIPS code as the place; the false MCD label is not shown. 2 MCD boundaries are shown in the following states in which MCDs have functionin governments: Connecticut, Maine, Massachusetts, Michigan, Minnesota, New Hampshire, New Jersey, New York, Pennsylvania, Rhode Island, Vermont, and Wisconsin. 3 Place label color correlates to the place fill color. 	 boundary symbol for only the highest-ranking of these boundaries. A ' ° ' following an MCD name denotes a false MCD. A ' ° ' following a place name indicates that a false MCD exists with the same name and FIPS code as the place; the false MCD label is not shown. MCD boundaries are shown in the following states in which MCDs have functioning governments: Connecticut, Maine, Massachusetts, Michigan, Minnesota, New Hampshire, New Jersey, New York, Pennsylvania, Rhode Island, Vermont, and Wisconsin. Place label color correlates to the place fill color. 	 boundary symbol for only the highest-ranking of these boundaries. 1 A ' ° ' following an MCD name denotes a false MCD. A ' ° ' following a place name indicates that a false MCD exists with the same name and FIPS code as the place; the false MCD label is not shown. 2 MCD boundaries are shown in the following states in which MCDs have functioning governments: Connecticut, Maine, Massachusetts, Michigan, Minnesota, New Hampshire, New Jersey, New York, Pennsylvania, Rhode Island, Vermont, and Wisconsin. 3 Place label color correlates to the place fill color. 	 boundary symbol for only the highest-ranking of these boundaries. 1 A ' ° ' following an MCD name denotes a false MCD. A ' ° ' following a place name indicates that a false MCD exists with the same name and FIPS code as the place; the false MCD label is not shown. 2 MCD boundaries are shown in the following states in which MCDs have functioning governments: Connecticut, Maine, Massachusetts, Michigan, Minnesota, New Hampshire, New Jersey, New York, Pennsylvania, Rhode Island, Vermont, and Wisconsin. 3 Place label color correlates to the place fill color. 	or Feature Not					
 boundary symbol for only the highest-ranking of these boundaries. A ' ° ' following an MCD name denotes a false MCD. A ' ° ' following a place name indicates that a false MCD exists with the same name and FIPS code as the place; the false MCD label is not shown. MCD boundaries are shown in the following states in which MCDs have functionin governments: Connecticut, Maine, Massachusetts, Michigan, Minnesota, New Hampshire, New Jersey, New York, Pennsylvania, Rhode Island, Vermont, and Wisconsin. Place label color correlates to the place fill color. 	 boundary symbol for only the highest-ranking of these boundaries. A '°' following an MCD name denotes a false MCD. A '°' following a place name indicates that a false MCD exists with the same name and FIPS code as the place; the false MCD label is not shown. MCD boundaries are shown in the following states in which MCDs have functionin governments: Connecticut, Maine, Massachusetts, Michigan, Minnesota, New Hampshire, New Jersey, New York, Pennsylvania, Rhode Island, Vermont, and Wisconsin. Place label color correlates to the place fill color. 	 boundary symbol for only the highest-ranking of these boundaries. A '°' following an MCD name denotes a false MCD. A '°' following a place name indicates that a false MCD exists with the same name and FIPS code as the place; the false MCD label is not shown. MCD boundaries are shown in the following states in which MCDs have functioning governments: Connecticut, Maine, Massachusetts, Michigan, Minnesota, New Hampshire, New Jersey, New York, Pennsylvania, Rhode Island, Vermont, and Wisconsin. Place label color correlates to the place fill color. 	 boundary symbol for only the highest-ranking of these boundaries. A '°' following an MCD name denotes a false MCD. A '°' following a place name indicates that a false MCD exists with the same name and FIPS code as the place; the false MCD label is not shown. MCD boundaries are shown in the following states in which MCDs have functioning governments: Connecticut, Maine, Massachusetts, Michigan, Minnesota, New Hampshire, New Jersey, New York, Pennsylvania, Rhode Island, Vermont, and Wisconsin. Place label color correlates to the place fill color. 	 boundary symbol for only the highest-ranking of these boundaries. A '°' following an MCD name denotes a false MCD. A '°' following a place name indicates that a false MCD exists with the same name and FIPS code as the place; the false MCD label is not shown. MCD boundaries are shown in the following states in which MCDs have functioning governments: Connecticut, Maine, Massachusetts, Michigan, Minnesota, New Hampshire, New Jersey, New York, Pennsylvania, Rhode Island, Vermont, and Wisconsin. Place label color correlates to the place fill color. 	Mhara stata county	and/or MC	'D houndarios a	aincida tha	man ahau	re the
						COUNTY				
					CODE NAME 00011 Broken Bo	ow Public Scho	ols			
					CODE NAME 00011 Broken Bo	ow Public Scho	ols			
					CODE NAME 00011 Broken Bo	ow Public Scho	rols			
					CODE NAME 00011 Broken Bo	ow Public Scho	ols			
					CODE NAME 00011 Broken Bo	ow Public Scho	ols			
					CODE NAME 00011 Broken Bo	ow Public Scho	pols			
					CODE NAME 00011 Broken Bo	ow Public Scho	pols			
Location of County within State Sheet Location within Entity	Location of County within State Sheet Location within Entity	Location of County within State Sheet Location within Entit	Location of County within State Sheet Location within Entit	Location of County within State Sheet Location within Entit	CODE NAME 00011 Broken Bc 03060 Ansley Pu	ow Public Schools		Shee	<u>t Locatio</u>	n within Entity
Location of County within State Sheet Location within Entity	Location of County within State Sheet Location within Entity	Location of County within State Sheet Location within Entit	Location of County within State Sheet Location within Entit	Location of County within State Sheet Location within Entity	CODE NAME 00011 Broken Bc 03060 Ansley Pu	ow Public Schools		Shee	t Locatio	n within Entity
Location of County within State Sheet Location within Entity	Location of County within State Sheet Location within Entity	Location of County within State Sheet Location within Entit	Location of County within State Sheet Location within Entit	Location of County within State Sheet Location within Entity	CODE NAME 00011 Broken Bc 03060 Ansley Pu	ow Public Schools		Shee	t Locatio	n within Entity
Location of County within State Sheet Location within Entity	Location of County within State Sheet Location within Entity	Location of County within State Sheet Location within Entit	Location of County within State Sheet Location within Entit	Location of County within State Sheet Location within Entity	CODE NAME 00011 Broken Bc 03060 Ansley Pu	ow Public Schools		Shee	<u>t Locatio</u>	n within Entity
Location of County within State Sheet Location within Entit	Location of County within State Sheet Location within Entit	Location of County within State Sheet Location within Entit	Location of County within State Sheet Location within Entit	Location of County within State Sheet Location within Entit	CODE NAME 00011 Broken Bc 03060 Ansley Pu	ow Public Schools		Shee	t Locatio	n within Entit

NAME: Custer County (041) ENTITY TYPE: County or statistically equivalent entity ST: Nebraska (31)



2010 SD MAP (INSET) 207631041B01